



Impervious Cover Reduction Action Plan for Upper Deerfield Township, Cumberland County, New Jersey

Prepared for Upper Deerfield Township by the Rutgers Cooperative Extension Water Resources Program

September 23, 2016







Table of Contents

Introduction	
Methodology	1
Green Infrastructure Practices	
Potential Project Sites	
Conclusion	

Attachment: Climate Resilient Green Infrastructure

- a. Green Infrastructure Sites
- b. Proposed Green Infrastructure Concepts
- c. Summary of Existing Conditions
- d. Summary of Proposed Green Infrastructure Practices

Introduction

Located in Cumberland County in southern New Jersey, Upper Deerfield Township is approximately 31.2 square miles in size. Figures 1 and 2 illustrate that Upper Deerfield Township is dominated by agriculture land use. A total of 17.3% of the municipality's land use is classified as urban. Of the urban land use in Upper Deerfield Township, rural residential is the dominant land use (Figure 3).

The New Jersey Department of Environmental Protection's (NJDEP) 2012 land use/land cover geographical information system (GIS) data layer categorizes Upper Deerfield Township into many unique land use areas, assigning a percent impervious cover for each delineated area. These impervious cover values were used to estimate the impervious coverage for Upper Deerfield Township. Based upon the 2012 NJDEP land use/land cover data, approximately 5.4% of Upper Deerfield Township has impervious cover. This level of impervious cover suggests that the streams in Upper Deerfield Township are likely sensitive streams.¹

Methodology

Upper Deerfield Township contains portions of six subwatersheds (Figure 4). For this impervious cover reduction action plan, projects have been identified in each of these watersheds. Initially, aerial imagery was used to identify potential project sites that contain extensive impervious cover. Field visits were then conducted at each of these potential project sites to determine if a viable option exists to reduce impervious cover or to disconnect impervious surfaces from draining directly to the local waterway or storm sewer system. During the site visit, appropriate green infrastructure practices for the site were determined. Sites that already had stormwater management practices in place were not considered.

¹ Caraco, D., R. Claytor, P. Hinkle, H. Kwon, T. Schueler, C. Swann, S. Vysotsky, and J. Zielinski. 1998. Rapid Watershed Planning Handbook. A Comprehensive Guide for Managing Urbanizing Watersheds. Prepared by Center For Watershed Protection, Ellicott City, MD. Prepared for U.S. Environmental Protection Agency, Office of Wetlands, Oceans and Watersheds and Region V. October 1998

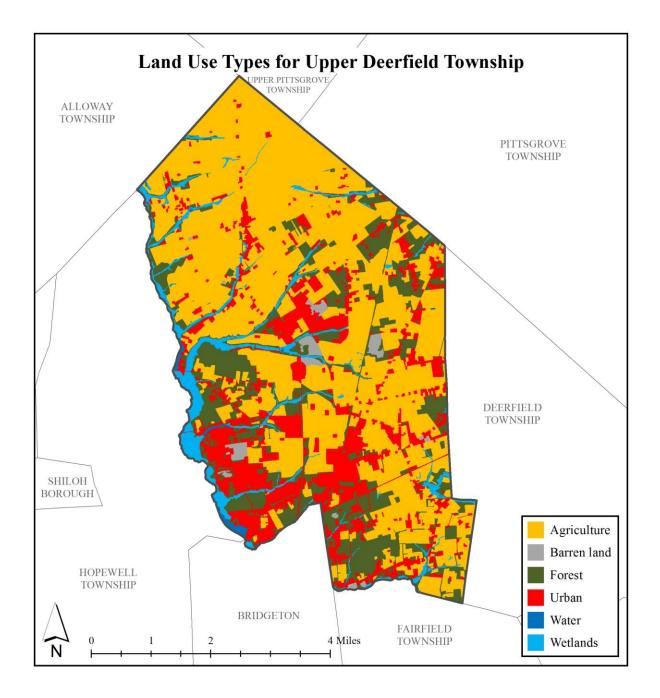


Figure 1: Map illustrating the land use in Upper Deerfield Township

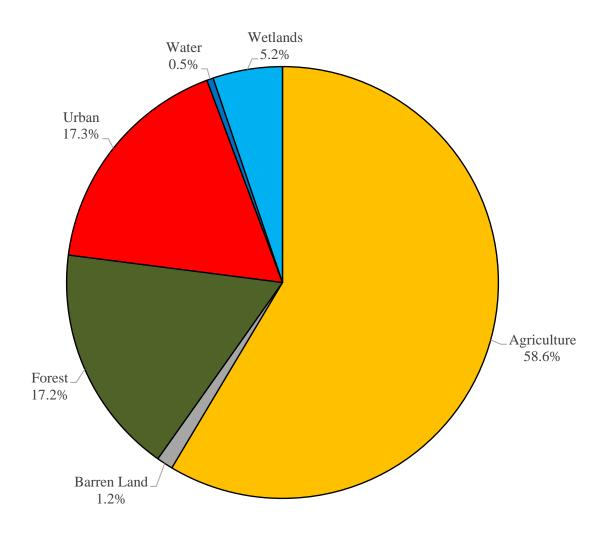


Figure 2: Pie chart illustrating the land use in Upper Deerfield Township

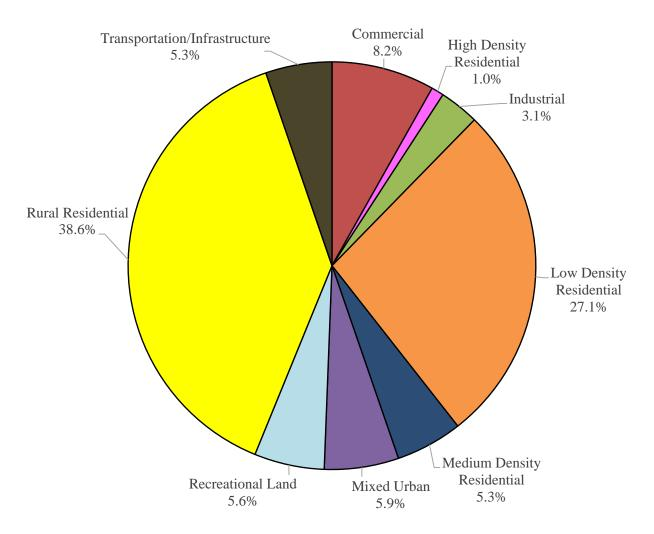


Figure 3: Pie chart illustrating the various types of urban land use in Upper Deerfield Township

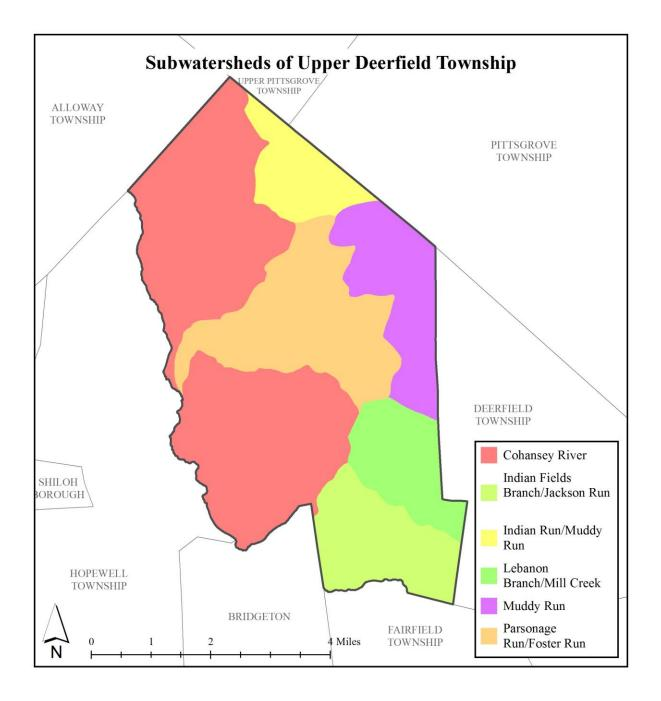


Figure 4: Map of the subwatersheds in Upper Deerfield Township

For each potential project site, specific aerial loading coefficients for commercial land use were used to determine the annual runoff loads for total phosphorus (TP), total nitrogen (TN), and total suspended solids (TSS) from impervious surfaces (Table 1). These are the same aerial loading coefficients that NJDEP uses in developing total maximum daily loads (TMDLs) for impaired waterways of the state. The percentage of impervious cover for each site was extracted from the 2012 NJDEP land use/land cover database. For impervious areas, runoff volumes were determined for the water quality design storm (1.25 inches of rain over two-hours) and for the annual rainfall total of 44 inches.

Preliminary soil assessments were conducted for each potential project site identified in Upper Deerfield Township using the United States Department of Agriculture Natural Resources Conservation Service Web Soil Survey, which utilizes regional and statewide soil data to predict soil types in an area. Several key soil parameters were examined (e.g., natural drainage class, saturated hydraulic conductivity of the most limiting soil layer (K_{sat}), depth to water table, and hydrologic soil group) to evaluate the suitability of each site's soil for green infrastructure practices. In cases where multiple soil types were encountered, the key soil parameters were examined for each soil type expected at a site.

For each potential project site, drainage areas were determined for each of the green infrastructure practices proposed at the site. These green infrastructure practices were designed to manage the 2-year design storm, enabling these practices to capture 95% of the annual rainfall. Runoff volumes were calculated for each proposed green infrastructure practice. The reduction in TSS loading was calculated for each drainage area for each proposed green infrastructure practice using the aerial loading coefficients in Table 1. The maximum volume reduction in stormwater runoff for each green infrastructure practice for a storm was determined by calculating the volume of runoff captured from the 2-year design storm. For each green infrastructure practice, peak discharge reduction potential was determined through hydrologic modeling in HydroCAD. For each green infrastructure practice, a cost estimate is provided. These costs are based upon the square footage of the green infrastructure practice and the real cost of green infrastructure practice implementation in New Jersey.

Land Cover	TP load (lbs/acre/yr)	TN load (lbs/acre/yr)	TSS load (lbs/acre/yr)
High, Medium Density Residential	1.4	15	140
Low Density, Rural Residential	0.6	5	100
Commercial	2.1	22	200
Industrial	1.5	16	200
Urban, Mixed Urban, Other Urban	1.0	10	120
Agriculture	1.3	10	300
Forest, Water, Wetlands	0.1	3	40
Barrenland/Transitional Area	0.5	5	60

Table 1: Aerial Loading Coefficients²

² New Jersey Department of Environmental Protection (NJDEP), Stormwater Best Management Practice Manual, 2004.

Green Infrastructure Practices

Green infrastructure is an approach to stormwater management that is cost-effective, sustainable, and environmentally friendly. Green infrastructure projects capture, filter, absorb, and reuse stormwater to maintain or mimic natural systems and to treat runoff as a resource. As a general principal, green infrastructure practices use soil and vegetation to recycle stormwater runoff through infiltration and evapotranspiration. When used as components of a stormwater management system, green infrastructure practices such as bioretention, green roofs, porous pavement, rain gardens, and vegetated swales can produce a variety of environmental benefits. In addition to effectively retaining and infiltrating rainfall, these practices can simultaneously help filter air pollutants, reduce energy demands, mitigate urban heat islands, and sequester carbon while also providing communities with aesthetic and natural resource benefits³. A wide range of green infrastructure practices have been evaluated for the potential project sites in Upper Deerfield Township. Each practice is discussed below.

Disconnected downspouts

This is often referred to as simple disconnection. A downspout is simply disconnected, prevented from draining directly to the roadway or storm sewer system, and directed to discharge water to a pervious area (i.e., lawn).



Pervious pavements

There are several types of permeable pavement systems including porous asphalt, pervious concrete, permeable pavers, and grass pavers. These surfaces are hard and support vehicle traffic but also allow water to infiltrate through the surface. They have an underlying stone layer to store stormwater runoff and allow it to slowly seep into the ground.



³ United States Environmental Protection Agency (USEPA), 2013. Watershed Assessment, Tracking, and Environmental Results, New Jersey Water Quality Assessment Report. <u>http://ofmpub.epa.gov/waters10/attains_state.control?p_state=NJ</u>

Bioretention systems/rain gardens

These are landscaped features that are designed to capture, treat, and infiltrate stormwater runoff. These systems can easily be incorporated into existing landscapes, improving aesthetics and creating wildlife habitat while managing stormwater runoff. Bioretention systems also can be used in soils that do not quickly infiltrate by incorporating an underdrain into the system.



Downspout planter boxes

These are wooden boxes with plants installed at the base of a downspout that provide an opportunity to beneficially reuse rooftop runoff.



Rainwater harvesting systems (cistern or rain barrel)

These systems capture rainwater, mainly from rooftops, in cisterns or rain barrels. The water can then be used for watering gardens, washing vehicles, or for other non-potable uses.



Bioswale

Bioswales are landscape features that convey stormwater from one location to another while removing pollutants and providing water an opportunity to infiltrate.



Stormwater planters

Stormwater planters are vegetated structures that are built into the sidewalk to intercept stormwater runoff from the roadway or sidewalk. Many of these planters are designed to allow the water to infiltrate into the ground while others are designed simply to filter the water and convey it back into the stormwater sewer system.



Tree filter boxes

These are pre-manufactured concrete boxes that contain a special soil mix and are planted with a tree or shrub. They filter stormwater runoff but provide little storage capacity. They are typically designed to quickly filter stormwater and then discharge it to the local sewer system.



Potential Project Sites

Attachment 1 contains information on potential project sites where green infrastructure practices could be installed. The recommended green infrastructure practice and the drainage area that the green infrastructure practice can treat are identified for each potential project site. For each practice, the recharge potential, TSS removal potential, maximum volume reduction potential per storm, and the peak reduction potential are provided. This information is also provided so that proposed development projects that cannot satisfy the New Jersey stormwater management requirements for major development can use one of the identified projects to offset a stormwater management deficit.⁴

⁴ New Jersey Administrative Code, N.J.A.C. 7:8, Stormwater Management, Statutory Authority: N.J.S.A. 12:5-3, 13:1D-1 et seq., 13:9A-1 et seq., 13:19-1 et seq., 40:55D-93 to 99, 58:4-1 et seq., 58:10A-1 et seq., 58:11A-1 et seq. and 58:16A-50 et seq., *Date last amended: April 19, 2010.*

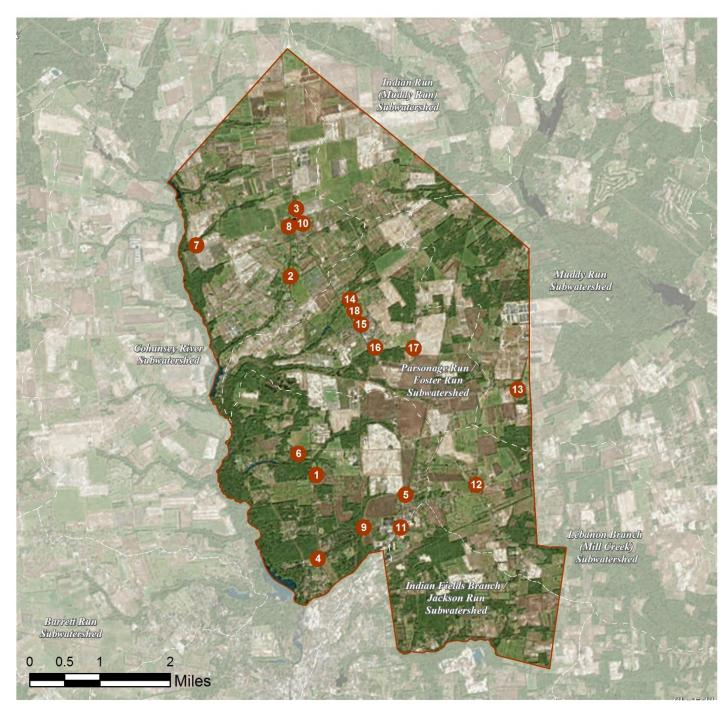
Conclusion

This impervious cover reduction action plan is meant to provide the municipality with a blueprint for implementing green infrastructure practices that will reduce the impact of stormwater runoff from impervious surfaces. These projects can be implemented by a wide variety of people such as boy scouts, girl scouts, school groups, faith-based groups, social groups, watershed groups, and other community groups.

Additionally, development projects that are in need of providing off-site compensation for stormwater impacts can use the projects in this plan as a starting point. The municipality can quickly convert this impervious cover reduction action plan into a stormwater mitigation plan and incorporate it into the municipal stormwater control ordinance.

a. Green Infrastructure Sites

UPPER DEERFIELD TOWNSHIP: GREEN INFRASTRUCTURE SITES



SITES WITHIN THE COHANSEY RIVER SUBWATERSHED:

- 1. Bethel Baptist Church
- 2. Deerfield Presbyterian Church
- 3. Deerfield Street Post Office
- 4. Deerfield United Methodist Church
- 5. First Wesleyan Church
- 6. Padgett Funeral Home
- 7. Silver Lake Community Church
- 8. Tri-County Lighthouse Baptist Church
- 9. Upper Deerfield Fire Company No. 1
- 10. Upper Deerfield Township Fire Department

SITES WITHIN THE INDIAN FIELDS BRANCH / JACKSON RUN SUBWATERSHED:

11. New Jersey State Police Department

SITES WITHIN THE LEBANON BRANCH (MILL CREEK) SUBWATERSHED:

12. Woodruff United Methodist Church

SITES WITHIN THE MUDDY RUN SUBWATERSHED:

13. Good News Assembly of God Church

SITES WITHIN THE PARSONAGE RUN / FOSTER RUN SUBWATERSHED:

- 14. Buddhist Temple
- 15. Charles F. Seabrook Elementary School / Elizabeth F. Moore School
- 16. Upper Deerfield Municipal Building & Senior Center
- 17. Upper Deerfield Township Public Works
- 18. Woodruff Elementary School

b. Proposed Green Infrastructure Concepts

BETHEL BAPTIST CHURCH




Subwatershed:	Cohansey River
Site Area:	87,619 sq. ft.
Address:	131 Love Lane Upper Deerfield, NJ 08302
Block and Lot:	Block 1109, Lot 2.01, 3



Rainwater draining from the roof can be harvested by installing a cistern. The water can be used to conduct car wash fundraisers or to water the existing landscape at the church. A preliminary soil assessment suggests that the soils have suitable drainage characteristics for green infrastructure.

Impervio	Impervious CoverExisting Loads from Impervious Cover (lbs/yr)				Runoff Volume from In	npervious Cover (Mgal)
%	sq. ft.	ТР	TN	TSS	For the 1.25" Water Quality Storm	For an Annual Rainfall of 44''
28	24,216	1.2	12.2	111.2	0.019	0.66

Recommended Green Infrastructure Practices	Recharge Potential (Mgal/yr)	TSS Removal Potential (lbs/yr)	Maximum Volume Reduction Potential (gal/storm)	Peak Discharge Reduction Potential (cu. ft./second)	Estimated Size (sq. ft.)	Estimated Cost
Rainwater harvesting	0.017	3	1,200	0.05	1,200 (gal)	\$2,400





Bethel Baptist Church

- rainwater harvesting
- C drainage area
- **[]** property line
 - 2015 Aerial: NJOIT, OGIS



DEERFIELD PRESBYTERIAN CHURCH



Subwatershed:	Cohansey River
Site Area:	198,493 sq. ft.
Address:	530 Old Deerfield Pike Upper Deerfield, NJ 08302
Block and Lot:	Block 406, Lot 27



Parking spaces in the southwest corner of the parking lot can be replaced with pervious pavement to capture and infiltrate stormwater. A rain garden can be installed in the turfgrass island to capture, treat, and infiltrate runoff from the northern parking lot. A preliminary soil assessment suggests that the soils have suitable drainage characteristics for green infrastructure.

Impervio	pervious Cover Existing Loads from Impervious Cover (lbs/yr) Runoff Volume from				npervious Cover (Mgal)	
%	sq. ft.	ТР	TN	TSS	For the 1.25" Water Quality Storm	For an Annual Rainfall of 44''
22	42,783	2.1	21.6	196.4	0.033	1.17

Recommended Green Infrastructure Practices	Recharge Potential (Mgal/yr)	TSS Removal Potential (lbs/yr)	Maximum Volume Reduction Potential (gal/storm)	Peak Discharge Reduction Potential (cu. ft./second)	Estimated Size (sq. ft.)	Estimated Cost
Bioretention system	0.063	10	4,024	0.12	540	\$2,700
Pervious pavement	0.139	23	8,550	0.27	2,340	\$58,500





Deerfield Presbyterian Church

- bioretention system
- pervious pavement
- C drainage area
- [] property line
- 2015 Aerial: NJOIT, OGIS



DEERFIELD STREET POST OFFICE



Subwatershed:	Cohansey River
Site Area:	18,120 sq. ft.
Address:	1542 NJ-77 Upper Deerfield, NJ 08313
Block and Lot:	Block 404, Lot 10






A rain garden can be installed to capture, treat, and infiltrate rooftop runoff. A preliminary soil assessment suggests that the soils have suitable drainage characteristics for green infrastructure.

Impervio	ous Cover	Existing Loads from Impervious Cover (lbs/yr)			Runoff Volume from In	npervious Cover (Mgal)
%	sq. ft.	ТР	TN	TSS	For the 1.25" Water Quality Storm	For an Annual Rainfall of 44''
55	9,900	0.5	5.0	45.5	0.008	0.27

Recommended Green Infrastructure Practices	Recharge Potential (Mgal/yr)	TSS Removal Potential (lbs/yr)	Maximum Volume Reduction Potential (gal/storm)	Peak Discharge Reduction Potential (cu. ft./second)	Estimated Size (sq. ft.)	Estimated Cost
Bioretention system	0.029	5	2,139	0.08	275	\$1,375





Deerfield Street Post Office

- bioretention system
- C drainage area
- [] property line
- 2015 Aerial: NJOIT, OGIS



DEERFIELD UNITED METHODIST CHURCH



Subwatershed:	Cohansey River
Site Area:	121,762 sq. ft.
Address:	1555 NJ-77 Upper Deerfield, NJ 08313
Block and Lot:	Block 202, Lot 18





Parking spots can be replaced with porous asphalt to capture and infiltrate stormwater. A preliminary soil assessment suggests that the soils have suitable drainage characteristics for green infrastructure.

Impervio	ous Cover	Existing Loads from Impervious Cover (lbs/yr)			Runoff Volume from Impervious Cover (Mgal)		
%	sq. ft.	ТР	TN	TSS	For the 1.25" Water Quality Storm	For an Annual Rainfall of 44''	
36	43,927	2.1	22.2	201.7	0.034	1.20	

Recommended Green Infrastructure Practices	Recharge Potential (Mgal/yr)	TSS Removal Potential (lbs/yr)	Maximum Volume Reduction Potential (gal/storm)	Peak Discharge Reduction Potential (cu. ft./second)	Estimated Size (sq. ft.)	Estimated Cost
Pervious pavement	0.720	121	29,987	1.99	7,140	\$178,500





Deerfield United Methodist Church

pervious pavement
drainage area
property line
2015 Aerial: NJOIT, OGIS



FIRST WESLEYAN CHURCH



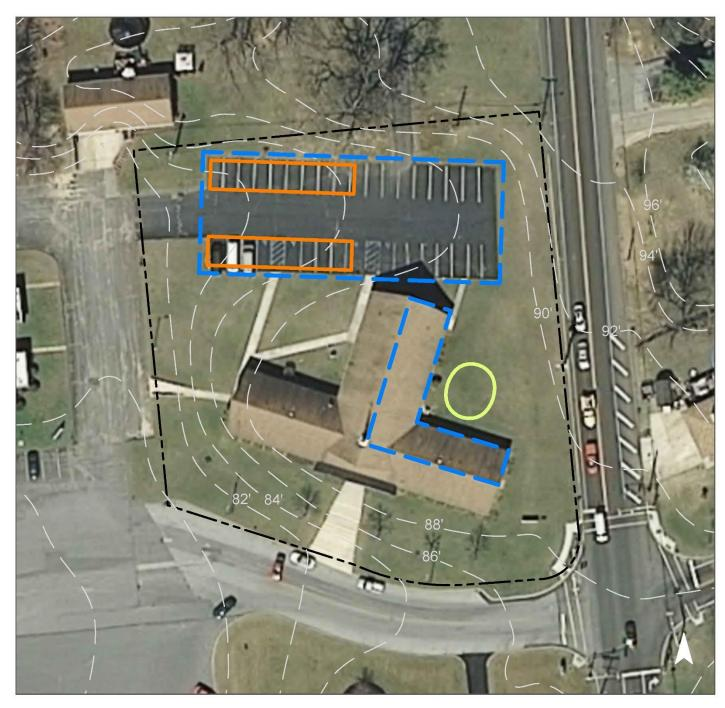
Subwatershed:	Cohansey River
Site Area:	68,188 sq. ft.
Address:	200 Laurel Heights Drive Upper Deerfield, NJ 08302
Block and Lot:	Block 1701, Lot 19



On the eastern side of the church a rain garden can be installed to capture, treat, and infiltrate rooftop runoff by disconnecting and redirecting five nearby downspouts. Pervious pavement can be used to replace existing parking spaces to allow stormwater a chance to infiltrate. A preliminary soil assessment suggests that the soils have suitable drainage characteristics for green infrastructure.

Impervio	ous Cover	Existing Loads from Impervious Cover (lbs/yr)			Runoff Volume from Impervious Cover (Mgal)		
%	sq. ft.	ТР	TN	TSS	For the 1.25" Water Quality Storm	For an Annual Rainfall of 44''	
65	44,218	2.1	22.3	203.0	0.034	1.21	

Recommended Green Infrastructure Practices	Recharge Potential (Mgal/yr)	TSS Removal Potential (lbs/yr)	Maximum Volume Reduction Potential (gal/storm)	Peak Discharge Reduction Potential (cu. ft./second)	Estimated Size (sq. ft.)	Estimated Cost
Bioretention system	0.101	17	9,398	0.28	814	\$4,070
Pervious pavement	0.371	62	27,190	1.02	3,240	\$81,000





First Wesleyan Church

- bioretention system
- pervious pavement
- C drainage area
- [] property line
- 2015 Aerial: NJOIT, OGIS



PADGETT FUNERAL HOME



Subwatershed:	Cohansey River
Site Area:	119,713 sq. ft.
Address:	1107 NJ-77 Upper Deerfield, NJ 08313
Block and Lot:	Block 1206, Lot 2



A rain garden can be installed to capture, treat, and infiltrate runoff and mitigate flooding in the northern parking lot. A preliminary soil assessment suggests that the soils have suitable drainage characteristics for green infrastructure.

Impervio	ous Cover	Existing Loads from Impervious Cover (lbs/yr)			Runoff Volume from Impervious Cover (Mgal)		
%	sq. ft.	ТР	TN	TSS	For the 1.25" Water Quality Storm	For an Annual Rainfall of 44''	
49	58,164	2.8	29.4	267.1	0.045	1.60	

Recommended Green Infrastructure Practices	Recharge Potential (Mgal/yr)	TSS Removal Potential (lbs/yr)	Maximum Volume Reduction Potential (gal/storm)	Peak Discharge Reduction Potential (cu. ft./second)	Estimated Size (sq. ft.)	Estimated Cost
Bioretention system	0.248	41	15,035	0.49	2,800	\$14,000





Padgett Funeral Home

- bioretention system
- C drainage area
- **[]** property line
 - 2015 Aerial: NJOIT, OGIS



SILVER LAKE COMMUNITY CHURCH



Subwatershed:	Cohansey River
Site Area:	117,822 sq. ft.
Address:	152 Silver Lake Road Upper Deerfield, NJ 08302
Block and Lot:	Block 1107, Lot 15



The existing swale can be converted into a bioswale, which would remove pollutants and convey water to the turfgrass area. Downspouts can be diverted into the bioswale as well. The parking lot is pitched toward the southwest, therefore the row of parking spaces furthest west in the parking lot can be replaced with porous asphalt to provide stormwater a chance to infiltrate. A preliminary soil assessment suggests that the soils have suitable drainage characteristics for green infrastructure.

Impervio	ous Cover	Existing Loads from Impervious Cover (lbs/yr)			Runoff Volume from Impervious Cover (Mgal)		
%	sq. ft.	ТР	TN	TSS	For the 1.25" Water Quality Storm	For an Annual Rainfall of 44''	
13	15,326	0.7	7.7	70.4	0.012	0.42	

Recommended Green Infrastructure Practices	Recharge Potential (Mgal/yr)	TSS Removal Potential (lbs/yr)	Maximum Volume Reduction Potential (gal/storm)	Peak Discharge Reduction Potential (cu. ft./second)	Estimated Size (sq. ft.)	Estimated Cost
Bioswale	0.035	6	2,573	0.10	1,160	\$5,800
Pervious pavement	0.182	30	13,367	0.50	1,520	\$38,000





Silver Lake Community Church

- bioswale
- pervious pavement
- C drainage area
- [] property line
 - 2015 Aerial: NJOIT, OGIS

40'

TRI-COUNTY LIGHTHOUSE BAPTIST CHURCH



Subwatershed:	Cohansey River
Site Area:	247,747 sq. ft.
Address:	149 Deerfield Drive Upper Deerfield, NJ 08302
Block and Lot:	Block 401 , Lot 4



The existing swale that is functioning as a non-natural conduit is conveying water from the parking lot to a turfgrass area. The existing conduit can be converted to a bioswale to prompt groundwater recharge and enhance aesthetics. A preliminary soil assessment suggests that the soils have suitable drainage characteristics for green infrastructure.

Impervio	Impervious CoverExisting Loads from Impervious Cover (lbs/yr)				Runoff Volume from Impervious Cover (Mgal)		
%	sq. ft.	ТР	TN	TSS	For the 1.25" Water Quality Storm	For an Annual Rainfall of 44''	
16	39,982	1.9	20.2	183.6	0.031	1.10	

Recommended Green Infrastructure Practices	Recharge Potential (Mgal/yr)	TSS Removal Potential (lbs/yr)	Maximum Volume Reduction Potential (gal/storm)	Peak Discharge Reduction Potential (cu. ft./second)	Estimated Size (sq. ft.)	Estimated Cost
Bioswale	0.160	27	11,743	0.44	1,400	\$7,000





Tri-County Lighthouse Baptist Church

bioswale

- C drainage area
- [] property line
 - 2015 Aerial: NJOIT, OGIS



UPPER DEERFIELD FIRE COMPANY NO. 1



Subwatershed:	Cohansey River
Site Area:	59,820 sq. ft.
Address:	1542 NJ-77 Upper Deerfield, NJ 0831
Block and Lot:	Block 404 , Lot 10,11,12



Rainwater can be harvested by installing a cistern at the fire company. The water can be used for cleaning emergency vehicles or for conducting car wash fundraisers. A preliminary soil assessment suggests that the soils have suitable drainage characteristics for green infrastructure.

Impervious CoverExisting Loads from Impervious Cover (lbs/yr)				Runoff Volume from Impervious Cover (Mgal)		
%	sq. ft.	ТР	TN	TSS	For the 1.25" Water Quality Storm	For an Annual Rainfall of 44''
55	32,921	1.6	16.6	151.2	0.026	0.90

Recommended Green Infrastructure Practices	Recharge Potential (Mgal/yr)	TSS Removal Potential (lbs/yr)	Maximum Volume Reduction Potential (gal/storm)	Peak Discharge Reduction Potential (cu. ft./second)	Estimated Size (sq. ft.)	Estimated Cost
Rainwater harvesting	0.076	13	4,500	0.21	4,500 (gal)	\$9,000





Upper Deerfield Fire Company No. 1

- rainwater harvesting
- C drainage area
- **[]** property line
 - 2015 Aerial: NJOIT, OGIS



UPPER DEERFIELD TOWNSHIP FIRE DEPARTMENT




Subwatershed:	Cohansey River
Site Area:	100,025 sq. ft.
Address:	69 Cornwell Drive Upper Deerfield, NJ 08302
Block and Lot:	Block 1901, Lot 15.01,15.02



Rainwater can be harvested by installing a cistern at the fire department. The water can be used for cleaning emergency vehicles or for conducting car wash fundraisers. Parking spaces in the southeast corner of the parking lot can be replaced with pervious pavement to capture and infiltrate stormwater. A rain garden can be installed to capture, treat, and infiltrate rooftop runoff. A preliminary soil assessment suggests that the soils have suitable drainage characteristics for green infrastructure.

Im	Impervious CoverExisting Loads from Impervious Cover (lbs/yr)				Runoff Volume from Impervious Cover (Mgal)		
%	, 0	sq. ft.	ТР	TN	TSS	For the 1.25" Water Quality Storm	For an Annual Rainfall of 44''
28	8	28,366	1.4	14.3	130.2	0.022	0.78

Recommended Green Infrastructure Practices	Recharge Potential (Mgal/yr)	TSS Removal Potential (lbs/yr)	Maximum Volume Reduction Potential (gal/storm)	Peak Discharge Reduction Potential (cu. ft./second)	Estimated Size (sq. ft.)	Estimated Cost
Bioretention system	0.083	14	5,146	0.23	844	\$4,220
Pervious pavement	0.055	9	4,989	0.15	515	\$12,875
Rainwater harvesting	0.019	3	1,200	0.05	1,200 (gal)	\$2,400





Upper Deerfield Township Fire Department

- bioretention system
- pervious pavement
- rainwater harvesting
- drainage area

П

- [] property line
 - 2015 Aerial: NJOIT, OGIS

40'

NEW JERSEY STATE POLICE DEPARTMENT



Subwatershed:	Indian Fields Branch / Jackson Run
Site Area:	106,147 sq. ft.
Address:	1 Landis Avenue Upper Deerfield, NJ 08302
Block and Lot:	Block 1903, Lot 3.01





Rainwater can be harvested by installing a cistern off of the northeast corner of the building. The water can be used to wash vehicles or to water the existing landscape. There is sediment build up in the upper east corner of the parking lot. A rain garden can be installed to capture, treat, and infiltrate runoff from the parking lot. Parking spaces can be replaced with pervious pavement to capture and infiltrate stormwater. A preliminary soil assessment suggests that the soils have suitable drainage characteristics for green infrastructure.

Impervio	ous Cover	Existing Loads from Impervious Cover (lbs/yr)			Runoff Volume from In	pervious Cover (Mgal)
%	sq. ft.	ТР	TN	TSS	For the 1.25" Water Quality Storm	For an Annual Rainfall of 44''
66	69,785	3.4	35.2	320.4	0.054	1.91

Recommended Green Infrastructure Practices	Recharge Potential (Mgal/yr)	TSS Removal Potential (lbs/yr)	Maximum Volume Reduction Potential (gal/storm)	Peak Discharge Reduction Potential (cu. ft./second)	Estimated Size (sq. ft.)	Estimated Cost
Bioretention systems	0.085	14	6,260	0.24	1,070	\$5,350
Pervious pavement	0.250	42	18,333	0.69	3,240	\$81,000
Rainwater harvesting	0.076	13	4,500	0.21	4,500 (gal)	\$9,000





New Jersey State Police Department

- bioretention system
- pervious pavement
 - rainwater harvesting
- drainage area
- **[]** property line

 \square

2015 Aerial: NJOIT, OGIS



WOODRUFF UNITED METHODIST CHURCH

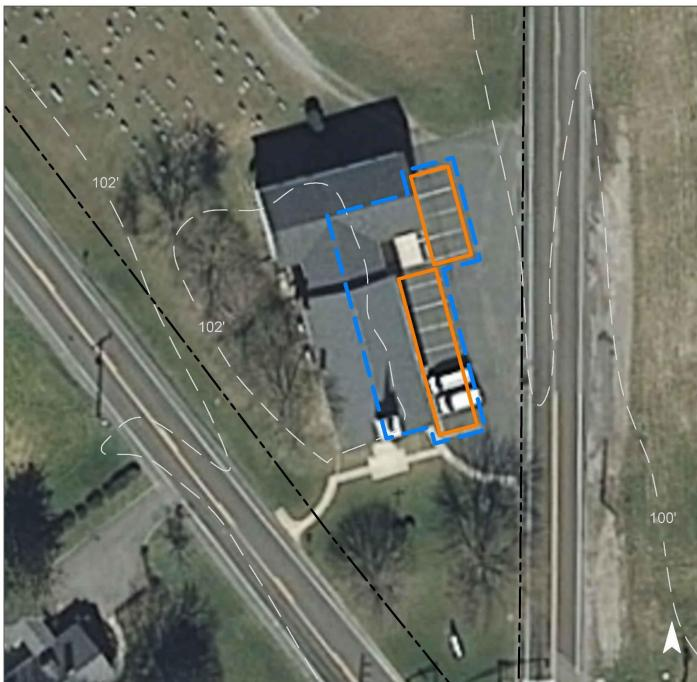


Subwatershed:	Lebanon Branch (Mill Creek)	
Site Area:	163,374 sq. ft.	
Address:	4 East Finley Road Upper Deerfield, NJ 08302	
Block and Lot:	Block 2105, Lot 1	

There are multiple downspouts that release rainwater onto the parking lot. Parking spaces can be replaced with pervious pavement to capture and infiltrate stormwater as well as help alleviate the erosion that is occurring across the street. A preliminary soil assessment suggests that the soils have suitable drainage characteristics for green infrastructure.

Impervio	Impervious CoverExisting Loads from Impervious Cover (lbs/yr)Runoff Volume from Impervious Cover (Mga				npervious Cover (Mgal)	
%	sq. ft.	ТР	TN	TSS	For the 1.25" Water Quality Storm	For an Annual Rainfall of 44''
11	18,024	0.9	9.1	82.8	0.014	0.49

Recommended Green Infrastructure Practices	Recharge Potential (Mgal/yr)	TSS Removal Potential (lbs/yr)	Maximum Volume Reduction Potential (gal/storm)	Peak Discharge Reduction Potential (cu. ft./second)	Estimated Size (sq. ft.)	Estimated Cost
Pervious pavement	0.126	21	9,275	0.35	1,680	\$42,000





Woodruff United Methodist Church

	pervious pavement
63	drainage area
[]	property line
	2015 Aerial: NJOIT, OGIS



GOOD NEWS ASSEMBLY OF GOD CHURCH



Subwatershed:	Muddy Run
Site Area:	59,334 sq. ft.
Address:	6 Holly Avenue Upper Deerfield, NJ 08302
Block and Lot:	Block 702, Lot 3, 10



The parking lot is gravel, and the church has a basement. Downspout planter boxes can be constructed along the east and south side of the building to allow roof runoff to be reused. A preliminary soil assessment suggests that the soils have suitable drainage characteristics for green infrastructure.

Impervio	Impervious Cover Existing Loads from Impervious Cover (lbs/yr) Runoff Volume from Impervious Cover (Mgal)				npervious Cover (Mgal)	
%	sq. ft.	ТР	TN	TSS	For the 1.25" Water Quality Storm	For an Annual Rainfall of 44''
73	43,589	2.1	22.0	200.1	0.034	1.20

Recommended Green Infrastructure Practices	Recharge Potential (Mgal/yr)	TSS Removal Potential (lbs/yr)	Maximum Volume Reduction Potential (gal/storm)	Peak Discharge Reduction Potential (cu. ft./second)	Estimated Size (sq. ft.)	Estimated Cost
Planter boxes	0.044	6	n/a	n/a	96	\$8,000





Good News Assembly of God Church

	planter box
[]	drainage area
[]	property line
	2015 Aerial: NJOIT, OGIS



BUDDHIST TEMPLE




Subwatershed:	Parsonage Run / Foster Run
Site Area:	272,060 sq. ft.
Address:	9 Northville Road Upper Deerfield, NJ 083
Block and Lot:	Block 502, Lot 7



Off of the southwest corner of the building there is a downspout that could be redirected into a downspout planter box to reuse roof runoff. At the time of the assessment the parking lot was in poor condition. When it comes time to repave, parking spaces can be replaced with pervious pavement to capture and infiltrate stormwater. A preliminary soil assessment suggests that the soils have suitable drainage characteristics for green infrastructure.

Impervio	ous Cover	Existing Loads from Impervious Cover (lbs/yr)			Runoff Volume from Impervious Cover (Mgal)		
%	sq. ft.	ТР	TN	TSS	For the 1.25" Water Quality Storm	For an Annual Rainfall of 44''	
17	46,179	2.2	23.3	212.0	0.036	1.27	

Recommended Green Infrastructure Practices	Recharge Potential (Mgal/yr)	TSS Removal Potential (lbs/yr)	Maximum Volume Reduction Potential (gal/storm)	Peak Discharge Reduction Potential (cu. ft./second)	Estimated Size (sq. ft.)	Estimated Cost
Planter box	0.011	1	n/a	n/a	24	\$2,000
Pervious pavement	0.345	58	25,350	0.95	3,250	\$81,250





Buddhist Temple



- [] property line
- 2015 Aerial: NJOIT, OGIS



CHARLES F. SEABROOK SCHOOL / ELIZABETH F. MOORE SCHOOL



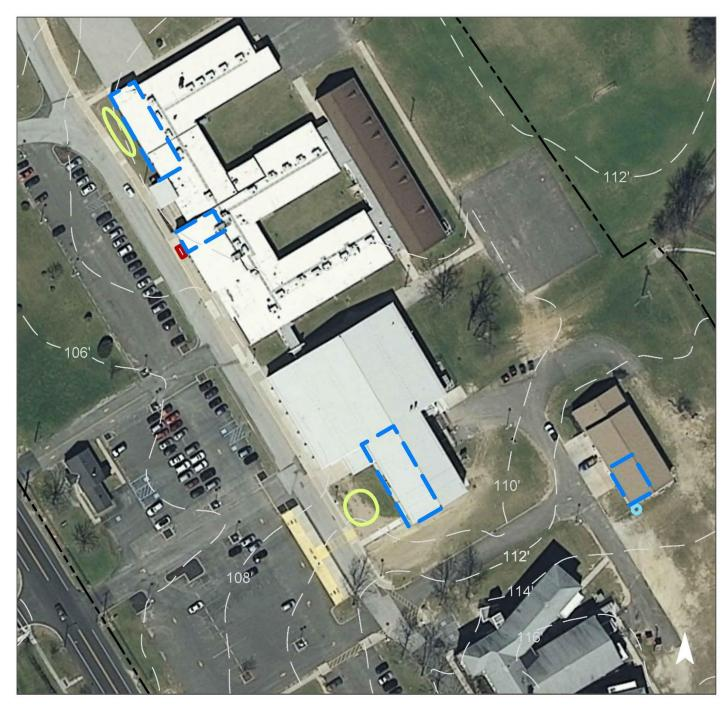
Subwatershed:	Parsonage Run / Foster Run
Site Area:	809,987 sq. ft.
Address:	1373 NJ-77 Upper Deerfield, NJ 08302
Block and Lot:	Block 813, Lot 2,3,4



A downspout planter box can be constructed to allow roof runoff to be captured and reused. Two rain gardens can be installed to capture, treat, and infiltrate rooftop runoff by disconnecting and redirecting nearby downspouts. Additionally, a cistern can be installed to harvest rainwater off of the building located in the southeast section of the property. The water can be used to water the existing landscaping or to wash vehicles. A preliminary soil assessment suggests that the soils have suitable drainage characteristics for green infrastructure.

Impervio	ous Cover	Existing Loads from Impervious Cover (lbs/yr)			Runoff Volume from In	npervious Cover (Mgal)
%	sq. ft.	ТР	TN	TSS	For the 1.25" Water Quality Storm	For an Annual Rainfall of 44''
46	373,364	18.0	188.6	1,714.3	0.291	10.24

Recommended Green Infrastructure Practices	Recharge Potential (Mgal/yr)	TSS Removal Potential (lbs/yr)	Maximum Volume Reduction Potential (gal/storm)	Peak Discharge Reduction Potential (cu. ft./second)	Estimated Size (sq. ft.)	Estimated Cost
Bioretention systems	0.176	30	12,940	0.49	1,510	\$7,550
Planter box	0.028	4	n/a	n/a	60	\$5,000
Rainwater harvesting	0.033	6	2,000	0.09	2,000 (gal)	\$4,000





Charles F. Seabrook School / Elizabeth F. Moore School

- bioretention system
- planter box
 - rainwater harvesting
- drainage area
- [] property line
- 2015 Aerial: NJOIT, OGIS



UPPER DEERFIELD MUNICIPAL BUILDING & SENIOR CENTER



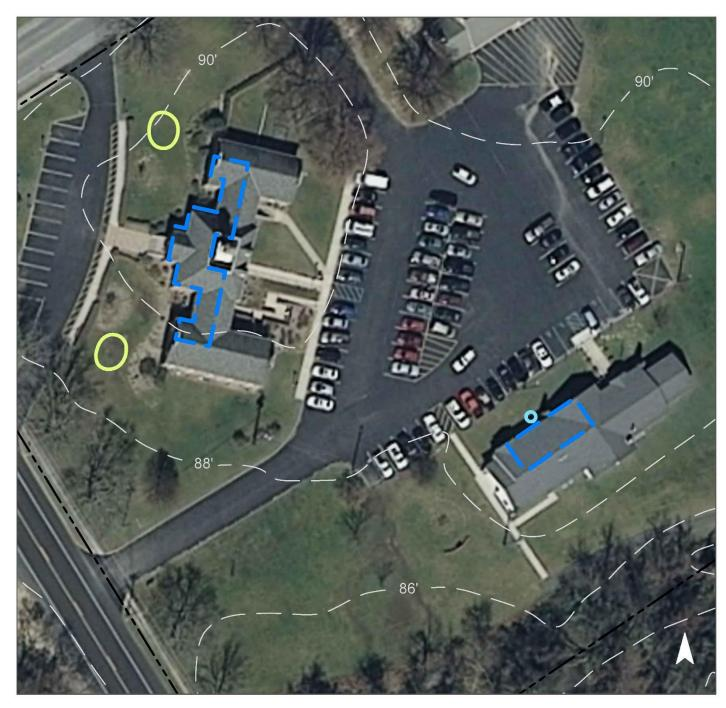
Subwatershed:	Parsonage Run / Foster Run
Site Area:	279,565 sq. ft.
Address:	1325 NJ-77 Upper Deerfield, NJ 08302
Block and Lot:	Block 803, Lot 3



There are directly connected downspouts along the front of the municipal building. Two rain gardens can be installed to capture, treat, and infiltrate rooftop runoff by disconnecting and redirecting nearby downspouts in this area. Additionally, a cistern can be installed in the front of the Senior Center to harvest rainwater. The water can be used for the existing landscaping. A preliminary soil assessment suggests that more soil testing would be required before determining the soil's suitability for green infrastructure.

Impervio	ous Cover	Existing Loads from Impervious Cover (lbs/yr)			Runoff Volume from Impervious Cover (Mgal)		
%	sq. ft.	ТР	TN	TSS	For the 1.25" Water Quality Storm	For an Annual Rainfall of 44''	
34	95,018	4.6	48.0	436.3	0.074	2.61	

Recommended Green Infrastructure Practices	Recharge Potential (Mgal/yr)	TSS Removal Potential (lbs/yr)	Maximum Volume Reduction Potential (gal/storm)	Peak Discharge Reduction Potential (cu. ft./second)	Estimated Size (sq. ft.)	Estimated Cost
Bioretention systems	0.064	11	4,690	0.18	650	\$3,250
Rainwater harvesting	0.028	5	2,000	0.08	2,000 (gal)	\$4,000





Upper Deerfield Municipal Building & Senior Center

- bioretention system
- rainwater harvesting
- C drainage area
- **[]** property line
 - 2015 Aerial: NJOIT, OGIS



UPPER DEERFIELD TOWNSHIP PUBLIC WORKS



Subwatershed:	Parsonage Run / Foster Run
Site Area:	468,267 sq. ft.
Address:	80 Old Burlington Road Upper Deerfield, NJ 08302
Block and Lot:	Block 803, Lot 10



A rain garden can be installed to capture, treat, and infiltrate runoff from the recreational field. Additionally, cisterns can be installed along two buildings to capture roof runoff, which can be recycled for washing trucks. A preliminary soil assessment suggests that the soils have suitable drainage characteristics for green infrastructure.

Impervio	ous Cover	Existing Loads from Impervious Cover (lbs/yr)			Runoff Volume from In	npervious Cover (Mgal)
%	sq. ft.	ТР	TN	TSS	For the 1.25" Water Quality Storm	For an Annual Rainfall of 44''
17	78,429	3.8	39.6	360.1	0.061	2.15

Recommended Green Infrastructure Practices	Recharge Potential (Mgal/yr)	TSS Removal Potential (lbs/yr)	Maximum Volume Reduction Potential (gal/storm)	Peak Discharge Reduction Potential (cu. ft./second)	Estimated Size (sq. ft.)	Estimated Cost
Bioretention system	0.091	15	5,535	0.18	930	\$4,650
Rainwater harvesting	0.076	13	4,638	0.15	2,300 (gal)	\$4,600





Upper Deerfield Twp Public Works

- bioretention system
- rainwater harvesting
- C drainage area
- **[]** property line
- 2015 Aerial: NJOIT, OGIS



WOODRUFF ELEMENTARY SCHOOL



Subwatershed:	Parsonage Run / Foster Run
Site Area:	816,592 sq. ft.
Address:	1373 NJ-77 Upper Deerfield, NJ 08302
Block and Lot:	Block 813, Lot 2



The downspouts at the school are directly connected, draining into the street which flows into the basin. Rain gardens can be built in three turfgrass areas in front of the school to capture, treat, and infiltrate rooftop runoff by disconnecting and redirecting nearby downspouts. A row of parking spots can be replaced with pervious pavement to infiltrate stormwater generated by the parking lot. A preliminary soil assessment suggests that the soils have suitable drainage characteristics for green infrastructure.

Imper	vious Cover		sting Loads f vious Cover		Runoff Volume from In	npervious Cover (Mgal)
%	sq. ft.	ТР	TN	TSS	For the 1.25" Water Quality Storm	For an Annual Rainfall of 44''
24	192,148	9.3	97.0	882.2	0.150	5.27

Recommended Green Infrastructure Practices	Recharge Potential (Mgal/yr)	TSS Removal Potential (lbs/yr)	Maximum Volume Reduction Potential (gal/storm)	Peak Discharge Reduction Potential (cu. ft./second)	Estimated Size (sq. ft.)	Estimated Cost
Bioretention systems	0.146	24	21,124	0.79	1,989	\$9,945
Pervious pavement	0.390	65	55,000	2.07	3,870	\$96,750





Woodruff Elementary School

- bioretention system
- pervious pavement
- C drainage area
- **[]** property line
 - 2015 Aerial: NJOIT, OGIS



c. Summary of Existing Conditions

Summary of Existing Site Conditions

					Exist	ing Annu	al Loads	,	I.C.	ſ
Subwatershed/Site Name/Total Site Info/GI Practice	Area (ac)	Area (SF)	Block	Lot	TP (lb/yr)	TN (lb/yr)	TSS (lb/yr)	I.C. %	Area (ac)	
COHANSEY RIVER SUBWATERSHED	26.15	1,139,309			16.4	171.6	1,560.2		7.80	
Bethel Baptist Church Total Site Info	2.01	87,619	1109	2.01,3	1.2	12.2	111.2	28	0.56	
Deerfield Presbyterian Church Total Site Info	4.56	198,493	406	27	2.1	21.6	196.4	22	0.98	
Deerfield Street Post Office Total Site Info	0.42	18,120	404	10	0.5	5.0	45.5	55	0.23	
Deerfield United Methodist Church Total Site Info	2.80	121,762	202	18	2.1	22.2	201.7	36	1.01	
First Wesleyan Church Total Site Info	1.57	68,188	1701	19	2.1	22.3	203.0	65	1.02	
Padgett Funeral Home Total Site Info	2.75	119,713	1206	2	2.8	29.4	267.1	49	1.34	
Silver Lake Community Church Total Site Info	2.70	117,822	1107	15	0.7	7.7	70.4	13	0.35	
Tri-County Lighthouse Baptist Total Site Info	5.69	247,747	401	4	1.9	20.2	183.6	16	0.92	
Upper Deerfield Fire Company No. 1 Total Site Info	1.37	59,820	404	10,11,12	1.6	16.6	151.2	55	0.76	
Upper Deerfield Township Fire Department Total Site Info	2.30	100,025	1901	15.01,15.02	1.4	14.3	130.2	28	0.65	
INDIAN FIELDS BRANCH / JACKSON RUN SUBWATERSHED	2.44	106,147			3.4	35.2	320.4		1.60	
New Jersey State Police Department Total Site Info	2.44	106,147	1903	3.01	3.4	35.2	320.4	66	1.60	

	Runoff Volumes	from I C
I.C.	Water Quality Storm	
Area	(1.25" over 2-hours)	Annual
(SF)	(Mgal)	(Mgal)
339,803	0.265	9.32
24,216	0.019	0.66
42,783	0.033	1.17
9,900	0.008	0.27
43,927	0.034	1.20
44,218	0.034	1.21
58,164	0.045	1.60
15,326	0.012	0.42
39,982	0.031	1.10
32,921	0.026	0.90
28,366	0.022	0.78
69,785	0.054	1.91
69,785	0.054	1.91

Summary of Existing Site Conditions

					Exist	ing Annu	al Loads		I.C.
Subwatershed/Site Name/Total Site Info/GI Practice	Area (ac)	Area (SF)	Block	Lot	TP (lb/yr)	TN (lb/yr)	TSS (lb/yr)	I.C. %	Area (ac)
LEBANON BRANCH (MILL CREEK) SUBWATERSHED	3.75	163,374			0.9	9.1	82.8		0.41
Woodruff United Methodist Church Total Site Info	3.75	163,374	2105	1	0.9	9.1	82.8	11	0.41
MUDDY RUN SUBWATERSHED	1.36	59,334			2.1	22.0	200.1		1.00
Good News Assembly of God Church Total Site Info	1.36	59,334	702	3,10	2.1	22.0	200.1	73	1.00
PARSONAGE RUN / FOSTER RUN SUBWATERSHED	60.75	2,646,471			37.9	396.5	3,604.9		18.02
Buddhist Temple Total Site Info	6.25	272,060	502	7	2.2	23.3	212.0	17	1.06
Charles F. Seabrook School / Elizabeth F. Moore School Total Site Info	18.59	809,987	813	2,3,4	18.0	188.6	1,714.3	46	8.57
Upper Deerfield Municipal Building & Senior Center Total Site Info	6.42	279,565	803	3	4.6	48.0	436.3	34	2.18
Upper Deerfield Township Public Works Total Site Info	10.75	468,267	803	10	3.8	39.6	360.1	17	1.80
Woodruff Elementary School Total Site Info	18.75	816,592	813	2	9.3	97.0	882.2	24	4.41

	Runoff Volumes	from I.C.
I.C.	Water Quality Storm	
Area	(1.25" over 2-hours)	Annual
(SF)	(Mgal)	(Mgal)
18,024	0.014	0.49
18,024	0.014	0.49
43,589	0.034	1.20
43,589	0.034	1.20
785,139	0.612	21.53
46,179	0.036	1.27
373,364	0.291	10.24
95,018	0.074	2.61
78,429	0.061	2.15
192,148	0.150	5.27

d. Summary of Proposed Green Infrastructure Practices

Summary of Proposed Green Infrastructure Practices

		Potential M	anagement Area			Max Volume	Peak Discharge					
				Recharge	TSS Removal	Reduction	Reduction	Size of	Unit		Total	I.C.
	Subwatershed/Site Name/Total Site Info/GI Practice	Area	Area	Potential	Potential	Potential	Potential	BMP	Cost	Unit	Cost	Treated
		(SF)	(ac)	(Mgal/yr)	(lbs/yr)	(gal/storm)	(cfs)	(SF)	(\$)	Unit	(\$)	%
		(~-)	()	((100, 51)	(8	(***)	(~*)	(*)	1	(*)	,0
	COHANSEY RIVER SUBWATERSHED	88,190	1.99	2.263	379	141,041	5.98	29,488			\$421,840	26.0%
1	Bethel Baptist Church											
	Rainwater harvesting	665	0.02	0.017	3	1,200	0.05	1,200	2	gal	\$2,400	2.7%
	Total Site Info	665	0.02	0.017	3	1,200	0.05	1,200			\$2,400	2.7%
2	Deerfield Presbyterian Church											
	Bioretention system	2,400	0.06	0.063	10	4,024	0.12	540	5	SF	\$2,700	5.6%
	Pervious pavement	5,350	0.12	0.139	23	8,550	0.27	2,340	25	SF	\$58,500	12.5%
	Total Site Info	7,750	0.18	0.202	34	12,574	0.39	2,880			\$61,200	18.1%
3	Deerfield Street Post Office											
	Bioretention system	1,120	0.03	0.029	5	2,139	0.08	275	5	SF	\$1,375	11.3%
	Total Site Info	1,120	0.03	0.029	5	2,139	0.08	275			\$1,375	11.3%
4	Deerfield United Methodist Church											
	Pervious pavement	27,650	0.63	0.720	121	29,987	1.99	7,140	25	SF	\$178,500	62.9%
	Total Site Info	27,650	0.63	0.720	121	29,987	1.99	7,140			\$178,500	62.9%
5	First Wesleyan Church											
	Bioretention system	3,870	0.09	0.101	17	9,398	0.28	814	5	SF	\$4,070	8.8%
	Pervious pavement	14,220	0.33	0.371	62	27,190	1.02	3,240	25	SF	\$81,000	32.2%
	Total Site Info	18,090	0.42	0.471	79	36,588	1.30	4,054			\$85,070	40.9%
6	Padgett Funeral Home											
	Bioretention system	9,500	0.22	0.248	41	15,035	0.49	2,800	5	SF	\$14,000	16.3%
	Total Site Info	9,500	0.22	0.248	41	15,035	0.49	2,800			\$14,000	16.3%
7	Silver Lake Community Church											
	Bioswale	1,345	0.03	0.035	6	2,573	0.10	1,160	5	SF	\$5,800	8.8%
	Pervious pavement	6,990	0.16	0.182	30	13,367	0.50	1,520	25	SF	\$38,000	45.6%
	Total Site Info	8,335	0.16	0.182	30	15,940	0.60	2,680			\$43,800	54.4%
8	Tri-County Lighthouse Baptist											
	Bioswale	6,140	0.14	0.160	27	11,743	0.44	1,400	5	SF	\$7,000	15.4%
	Total Site Info	6,140	0.14	0.160	27	11,743	0.44	1,400			\$7,000	15.4%

Summary of Proposed Green Infrastructure Practices

	Potential M	Ianagement Area			Max Volume	Peak Discharge					
	1 otonitar iv		Recharge	TSS Removal	Reduction	Reduction	Size of	Unit		Total	I.C.
Subwatershed/Site Name/Total Site Info/GI Practice	Area	Area	Potential	Potential	Potential	Potential	BMP	Cost	Unit	Cost	Treated
	(SF)	(ac)	(Mgal/yr)	(lbs/yr)	(gal/storm)	(cfs)	(SF)	(\$)	Oint	(\$)	%
0 Unner Deerfield Fire Company No. 1											
9 Upper Deerfield Fire Company No. 1 Rainwater harvesting	2,910	0.07	0.076	13	4,500	0.21	4,500	2	مما	\$9,000	8.8%
Total Site Info	2,910 2,910	0.07 0.07	0.076 0.076	13 13	4,500 4,500	0.21 0.21	4,500 4,500	2	gal	\$9,000 \$9,000	8.8%
	2,710	0.07	0.070	15	4,500	0.21	4,500			φ 9,000	0.0 /0
10 Upper Deerfield Township Fire Department											
Bioretention system	3,190	0.07	0.083	14	5,146	0.23	844	5	SF	\$4,220	11.2%
Pervious pavement	2,110	0.05	0.055	9	4,989	0.15	515	25	SF	\$12,875	7.4%
Rainwater harvesting	730	0.02	0.019	3	1,200	0.05	1,200	2	gal	\$2,400	2.6%
Total Site Info	6,030	0.14	0.157	26	11,335	0.43	2,559		C	\$19,495	21.3%
INDIAN FIELDS BRANCH / JACKSON RUN SUBWATERSHED	15 800	0.36	0.412	69	29,093	1.14	8,810			¢05 350	22.6%
INDIAN FIELDS DRANCH / JACKSON KUN SUDWATERSHED	15,800	0.30	0.412	09	29,095	1.14	0,010			\$95,350	22.070
11 New Jersey State Police Department											
Bioretention systems	3,275	0.08	0.085	14	6,260	0.24	1,070	5	SF	\$5,350	4.7%
Pervious pavement	9,590	0.22	0.250	42	18,333	0.69	3,240	25	SF	\$81,000	13.7%
Rainwater harvesting	2,935	0.07	0.076	13	4,500	0.21	4,500	2	gal	\$9,000	4.2%
Total Site Info	15,800	0.36	0.412	69	29,093	1.14	8,810			\$95,350	22.6%
LEBANON BRANCH (MILL CREEK) SUBWATERSHED	4,850	0.11	0.126	21	9,275	0.35	1,680			\$42,000	26.9%
	,										
12 Woodruff United Methodist Church	4.050	0.11	0.106	01	0.075	0.25	1 (00	25	0 F	¢ 4 2 000	96.000
Pervious pavement	4,850	0.11	0.126	21	9,275	0.35	1,680	25	SF	\$42,000	26.9%
Total Site Info	4,850	0.11	0.126	21	9,275	0.35	1,680			\$42,000	26.9%
MUDDY RUN SUBWATERSHED	1,670	0.04	0.044	6	n/a	n/a	96			\$8,000	3.8%
13 Good News Assembly of God Church											
Planter boxes	1,670	0.04	0.044	6	n/a	n/a	96	1,000	box	\$8,000	3.8%
Total Site Info	1,670	0.04	0.044	6			96			\$8,000	3.8%

Image: State Name:Total Site InforGI Practice Image: State Name:Total Site Name:Total Site Name:Total Site InforGI Practice Image: State Name:Total Site Name:Total Site InforGI Practice Image: State Name:State Name:Total Site Name:Total Site Name:Total Site Info		Potential Ma	anagement Area			Max Volume	Peak Discharge					
Subwatershed/Site Name/Total Site Info/GI Practice Area (SF) Area (SF) Potential (Maglyy) Potential (Maglyy) Potential (Maglyy) Potential (Maglyy) Potential (Maglyy) Potential (SF) BMP (SF) Cost (S) Unit (S) Unit (S) Unit (S) Unit (S) Unit (S) Unit (S) Unit (S) <thunit (S) Unit (S) <thu< th=""><th></th><th></th><th>0</th><th>Recharge</th><th>TSS Removal</th><th></th><th>e</th><th>Size of</th><th>Unit</th><th></th><th>Total</th><th>I.C.</th></thu<></thunit 			0	Recharge	TSS Removal		e	Size of	Unit		Total	I.C.
Image: second second systems image: system ima	Subwatershed/Site Name/Total Site Info/GI Practice	Area	Area	•	Potential	Potential	Potential	BMP	Cost	Unit	Cost	Treated
14 Buddhist Temple Pervious pavement 13,260 0.30 0.345 58 25,350 0.95 3,250 25 SF \$81,250 28,77 Planter box 405 0.01 0.011 1 n/a n/a 24 1,000 box \$2,000 0.99 Total Site Info 13,665 0.31 0.356 59 25,550 0.95 3,274 box \$83,250 29,67 15 Charles F. Seabrook School / Elizabeth F. Moore School s83,250 20,028 4 n/a n/a 60 1,000 box \$5,000 0.39 Planter box 1,085 0.02 0.028 4 n/a n/a 60 1,000 box \$5,000 0.39 Rainwater harvesting 1,275 0.03 0.238 39 14,940 0.88 35 2.49 1.49 1.46,50 2.49 1.46,550 2.49 1.46,550 2.49 1.46,550 2.49 1.49 3.50 2.49 1.46,50 1.46,50 1.46,50 1.46,50 1.46,50 1.46,50 1.46,50										e me		
Pervious pavement 13,260 0.30 0.345 58 25,350 0.95 3,250 25 SF \$81,250 28.7 Planter box 405 0.01 0.011 1 n/a n/a 24 1,000 box \$2,000 0.99 Total Site Info 13,665 0.31 0.356 59 25,350 0.95 3,274 v \$83,250 29,67 15 Charles F. Scabrook School / Elizabeth F. Moore School 0.16 0.176 30 12,940 0.49 1,510 5 SF \$7,550 1.89 Planter box 1.085 0.02 0.028 4 n/a n/a 60 1,000 box \$5,000 0.39 Total Site Info 9,130 0.21 0.238 39 14,940 0.8 3,570 \$16,850 5 \$16 \$16,000 1.19 \$16,050 5 \$17 \$1,250 2.69 \$16 \$6,000 1.19 \$16,050 1.19<	PARSONAGE RUN / FOSTER RUN SUBWATERSHED	53,326	1.22	1.389	232	133,277	4.98	18,583			\$222,995	6.8%
Pervious pavement 13,260 0.30 0.345 58 25,350 0.95 3,250 25 SF \$81,250 28.7 Planter box 405 0.01 0.011 1 n/a n/a 24 1.000 box \$2,000 0.97 Total Site Info 13,665 0.31 0.356 59 25,350 0.95 3,274 V \$83,250 29,67 15 Charles F. Scabrook School / Elizabeth F. Moore School 0.16 0.176 30 12,940 0.49 1,510 5 SF \$7,550 1.88 Planter box 1.085 0.02 0.028 4 n/a n/a 60 1,000 box \$5,000 0.33 Total Site Info 0.21 0.28 39 14,940 0.8 3,57 \$1,650 2,49 16 Upper Deerfield Municipal Building & Senior Center \$1,055 0.02 0.028 2,000 0.08 2,000 2,650 \$7,50	14 Buddhist Temple											
Planter box 405 0.01 0.011 1 n/a n/a n/a 24 1,00 box \$2,000 0.99 Total Site Info 13,665 0.31 0.356 59 25,350 0.95 3,274 \$83,250 29,66 15 Charles F. Seabrook School / Elizabeth F. Moore School Elizabeth F. Moore School 67,70 0.16 0.0176 30 12,940 0.49 1,510 55 SF \$7,550 1.8 Planter box 6,770 0.16 0.02 0.028 4 n/a n/a n/a 60 1,000 box \$5,000 0.33 Rainwater harvesting 1,275 0.03 0.033 6 2,000 0.09 2,000 2 gal \$4,000 0.39 16 Upper Decrifield Municipal Building & Senior Center E E SF \$3,250 2.49 1.4940 0.58 3,570 2.4 84,000 1.14 9,000 2.8 2.5 55 57 \$3,250 2.49 16 Upper Decrifield Municipal Building & Senior Center	•	13,260	0.30	0.345	58	25,350	0.95	3,250	25	SF	\$81,250	28.7%
15 Charles F. Scabrook School / Elizabeth F. Moore School Bioretention systems 6,770 0.16 0.176 30 12,940 0.49 1,510 5 SF \$7,550 1.88 Planter box 1,085 0.02 0.028 4 n/a n/a 60 1,000 box \$5,000 0.39 Rainwater harvesting 1,275 0.03 0.033 6 2,000 0.09 2,000 2 gal \$4,000 0.39 16 Upper Decrifeld Municipal Building & Senior Center Bioretention systems 2,455 0.06 0.064 11 4,690 0.18 650 5 \$5 \$3,250 2.69 Rainwater harvesting 1,065 0.02 0.028 5 2,000 0.08 2,000 2 gal \$4,000 1.19 Total Site Info 3,520 0.08 0.092 15 6,690 0.26 2,650 \$7,250 3.79 17 Upper Deerfield Township Public Works Bioretention system 3,500 0.08 0.091 15 5,535 0.18 930 5 <td< td=""><td></td><td>405</td><td>0.01</td><td>0.011</td><td></td><td>n/a</td><td>n/a</td><td></td><td></td><td>box</td><td>\$2,000</td><td>0.9%</td></td<>		405	0.01	0.011		n/a	n/a			box	\$2,000	0.9%
Bioretention systems 6,770 0.16 0.176 30 12,940 0.49 1,510 5 SF \$7,550 1.89 Planter box 1,085 0.02 0.028 4 n/a n/a 60 1,000 box \$5,000 0.39 Rainwater harvesting 1,275 0.03 0.033 6 2,000 0.09 2,000 2 gal \$4,000 0.39 Total Site Info 9,130 0.21 0.238 39 14,940 0.58 3,570 × \$16,550 2.49 16 Upper Deerfield Municipal Building & Senior Center	Total Site Info	13,665	0.31	0.356	59	25,350	0.95	3,274			\$83,250	29.6%
Planter box 1,085 0.02 0.028 4 n/a n/a 60 1,000 box \$5,000 0.39 Rainwater harvesting 1,275 0.03 0.033 6 2,000 0.09 2,000 2 gal \$4,000 0.39 Total Site Info 9,130 0.21 0.238 39 14,940 0.58 3,570 2 gal \$4,000 0.39 16 Upper Deerfield Municipal Building & Senior Center Number of the senior systems 2,455 0.06 0.064 11 4,690 0.18 650 5 SF \$3,250 2.69 Rainwater harvesting 1,065 0.02 0.028 5 2,000 0.08 2,000 2 gal \$4,000 1.19 Total Site Info 3,520 0.08 0.092 15 6,690 0.26 2,650 \$7,250 3.79 17 Upper Deerfield Township Public Works Number of the senior State of the senio	15 Charles F. Seabrook School / Elizabeth F. Moore School											
Rainwater harvesting Total Site Info 1,275 0.03 0.032 6 2,000 0.09 2,000 2 gal \$4,000 0.39 16 Upper Deerfield Municipal Building & Senior Center 3 39 14,940 0.58 3,570 2 gal \$4,000 0.39 16 Upper Deerfield Municipal Building & Senior Center 2,455 0.06 0.064 11 4,690 0.18 650 5 SF \$3,250 2.69 Rainwater harvesting Rainwater harvesting 1,065 0.02 0.028 5 2,000 0.08 2,000 2 gal \$4,000 1.19 Total Site Info 3,520 0.08 0.092 15 6,690 0.26 2,650 \$7,250 3.79 17 Upper Deerfield Township Public Works 3,500 0.08 0.091 15 5,535 0.18 930 5 SF \$4,650 4.59 Rainwater harvesting Rainwater harvesting 3,500 0.08 0.091 15 5,535 0.18 930 5 SF \$4,650 4.59 Bioretention system 6,430 </td <td>Bioretention systems</td> <td>6,770</td> <td>0.16</td> <td>0.176</td> <td>30</td> <td>12,940</td> <td>0.49</td> <td>1,510</td> <td>5</td> <td>SF</td> <td>\$7,550</td> <td>1.8%</td>	Bioretention systems	6,770	0.16	0.176	30	12,940	0.49	1,510	5	SF	\$7,550	1.8%
Total Site Info 9,130 0.21 0.238 39 14,940 0.58 3,570 \$16,550 2.49 16 Upper Deerfield Municipal Building & Senior Center 2,455 0.06 0.064 11 4,690 0.18 650 5 SF \$3,250 2.69 Rainwater harvesting 1,065 0.02 0.028 5 2,000 0.08 2,000 2 gal \$4,000 1.19 Total Site Info 3,520 0.08 0.092 15 6,690 0.26 2,650 \$7,250 3.79 17 Upper Deerfield Township Public Works 3,500 0.08 0.091 15 5,535 0.18 930 5 SF \$4,600 3.79 17 Upper Deerfield Township Public Works 3,500 0.07 0.076 13 4,638 0.15 2,300 2 gal \$4,600 3.79 16 Woodruff Elementary School 6,430 0.15 0.168 28 10,173 0.33 3,230 \$9,250 8.29 18 Woodruff Elementary School 1,4975 <td>Planter box</td> <td>1,085</td> <td>0.02</td> <td>0.028</td> <td>4</td> <td>n/a</td> <td>n/a</td> <td>60</td> <td>1,000</td> <td>box</td> <td>\$5,000</td> <td>0.3%</td>	Planter box	1,085	0.02	0.028	4	n/a	n/a	60	1,000	box	\$5,000	0.3%
16 Upper Deerfield Municipal Building & Senior Center Bioretention systems 2,455 0.06 0.064 11 4,690 0.18 650 5 SF \$3,250 2.69 Rainwater harvesting 1,065 0.02 0.028 5 2,000 0.08 2,000 2 gal \$4,000 1.19 Total Site Info 3,520 0.08 0.092 15 6,690 0.26 2,650 \$7,250 3.79 17 Upper Deerfield Township Public Works Bioretention system 3,500 0.08 0.091 15 5,535 0.18 930 5 SF \$4,650 4.59 Rainwater harvesting 2,930 0.07 0.076 13 4,638 0.15 2,300 2 gal \$4,600 3.79 Total Site Info 6,430 0.15 0.168 28 10,173 0.33 3,230 \$9,250 8.29 18 Woodruff Elementary School Bioretention systems 5,666 0.13 0.146 24 21,124 0.79 1,989 5 SF \$9,9,45 2.99	Rainwater harvesting	1,275	0.03	0.033	6	2,000	0.09	2,000	2	gal	\$4,000	0.3%
Bioretention systems 2,455 0.06 0.064 11 4,690 0.18 650 5 SF \$\$3,250 2.69 Rainwater harvesting 1,065 0.02 0.028 5 2,000 0.08 2,000 2 gal \$\$4,000 1.19 Total Site Info 3,520 0.08 0.092 15 6,690 0.26 2,650 \$\$7,250 3.79 17 Upper Deerfield Township Public Works 3,500 0.08 0.091 15 5,535 0.18 930 5 SF \$\$4,650 4.59 Rainwater harvesting 3,500 0.08 0.091 15 5,535 0.18 930 5 SF \$\$4,650 4.59 Rainwater harvesting 2,930 0.07 0.076 13 4,638 0.15 2,300 2 gal \$\$4,600 3.79 Total Site Info 6,430 0.15 0.168 28 10,173 0.33 3,230 \$\$9,250 8.29 18 Woodruff Elementary School 5,606 0.13 0.146 24 <td< td=""><td>Total Site Info</td><td>9,130</td><td>0.21</td><td>0.238</td><td>39</td><td>14,940</td><td>0.58</td><td>3,570</td><td></td><td></td><td>\$16,550</td><td>2.4%</td></td<>	Total Site Info	9,130	0.21	0.238	39	14,940	0.58	3,570			\$16,550	2.4%
Rainwater harvesting Total Site Info1,065 3,5200.02 0.080.028 0.0925 152,000 6,6900.08 0.262,000 2,6502 gal\$4,000 \$7,2501.19 3,7917Upper Deerfield Township Public WorksBioretention system Rainwater harvesting Total Site Info3,500 2,9300.08 0.070.091 0.07615 13 4,6385,535 0.18930 2,300 2 9305 8F 84,6504.59 4.59 4.59 84,60018Woodruff Elementary School	16 Upper Deerfield Municipal Building & Senior Center											
Total Site Info 3,520 0.08 0.092 15 6,690 0.26 2,650 \$7,250 3.79 17 Upper Deerfield Township Public Works Bioretention system 3,500 0.08 0.091 15 5,535 0.18 930 5 SF \$4,650 4.59 Rainwater harvesting 2,930 0.07 0.076 13 4,638 0.15 2,300 2 gal \$4,600 3.79 Total Site Info 6,430 0.15 0.168 28 10,173 0.33 3,230 \$9,250 8.29 18 Woodruff Elementary School	Bioretention systems	2,455	0.06	0.064	11	4,690	0.18	650	5	SF	\$3,250	2.6%
17 Upper Deerfield Township Public Works Bioretention system 3,500 0.08 0.091 15 5,535 0.18 930 5 SF \$4,650 4.59 Rainwater harvesting 2,930 0.07 0.076 13 4,638 0.15 2,300 2 gal \$4,600 3.79 Total Site Info 6,430 0.15 0.168 28 10,173 0.33 3,230 \$9,250 8.29 18 Woodruff Elementary School E E E E 14,975 0.34 0.390 65 55,000 2.07 3,870 25 SF \$9,9,455 2.99 Pervious pavement 14,975 0.34 0.390 65 55,000 2.07 3,870 25 SF \$96,750 7.89	Rainwater harvesting	1,065	0.02	0.028	5	2,000	0.08	2,000	2	gal	\$4,000	1.1%
Bioretention system 3,500 0.08 0.091 15 5,535 0.18 930 5 SF \$4,650 4.59 Rainwater harvesting 2,930 0.07 0.076 13 4,638 0.15 2,300 2 gal \$4,600 3.79 Total Site Info 6,430 0.15 0.168 28 10,173 0.33 3,230 \$9,250 8.29 18 Woodruff Elementary School 5,606 0.13 0.146 24 21,124 0.79 1,989 5 SF \$9,945 2.99 Pervious pavement 14,975 0.34 0.390 65 55,000 2.07 3,870 25 SF \$9,945 2.99	Total Site Info	3,520	0.08	0.092	15	6,690	0.26	2,650			\$7,250	3.7%
Rainwater harvesting Total Site Info2,930 6,4300.07 0.150.076 0.16813 284,638 10,1730.15 0.332,300 3,2302 gal\$4,600 \$9,2503.79 8.2918 Woodruff Elementary School Bioretention systems Pervious pavement5,606 14,9750.13 0.340.146 0.39024 6521,124 55,0000.79 2.071,989 3,8705 25SF 2.99 \$96,7505,99 7.89	17 Upper Deerfield Township Public Works											
Total Site Info 6,430 0.15 0.168 28 10,173 0.33 3,230 \$9,250 8.2% 18 Woodruff Elementary School	Bioretention system	3,500	0.08	0.091	15	5,535	0.18	930	5	SF	\$4,650	4.5%
18 Woodruff Elementary School Bioretention systems 5,606 0.13 0.146 24 21,124 0.79 1,989 5 SF \$9,945 2.9% Pervious pavement 14,975 0.34 0.390 65 55,000 2.07 3,870 25 SF \$96,750 7.8%	Rainwater harvesting	2,930	0.07	0.076	13	4,638	0.15	2,300	2	gal	\$4,600	3.7%
Bioretention systems5,6060.130.1462421,1240.791,9895SF\$9,9452.9%Pervious pavement14,9750.340.3906555,0002.073,87025SF\$96,7507.8%	Total Site Info	6,430	0.15	0.168	28	10,173	0.33	3,230			\$9,250	8.2%
Pervious pavement 14,975 0.34 0.390 65 55,000 2.07 3,870 25 SF \$96,750 7.89	18 Woodruff Elementary School											
I , , , , , , , , , , , , , , , , , , ,	Bioretention systems	5,606	0.13	0.146	24	21,124	0.79	1,989	5	SF	\$9,945	2.9%
Total Site Info 20.581 0.47 0.536 90 76.124 2.86 5.859 \$106.695 10.79	Pervious pavement	14,975	0.34	0.390	65	55,000	2.07	3,870	25	SF	\$96,750	7.8%
	Total Site Info	20,581	0.47	0.536	90	76,124	2.86	5,859			\$106,695	10.7%